

Karl-Bank

Kallabakki



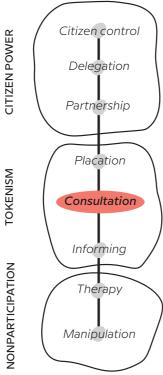
LOCATION Djúpivogur, Iceland

TIME PERIOD

Since 2017

THE PROJECT

The project is located on Kallabakki. This place was originally a sloping grassland on cliffs with a point of view on the town. However in the 1970s, it turned into car facilities. Thereafter, the space was left abandoned and used as a parking lot. The aim of the project was to turn the area into a public space where locals or visitors can rest, talk and enjoy the environment.



RESULT

The targeted impact was achieved. The place is now used as a public space instead of being a parking lot. It also reinforces traffic safety, because those who are walking are separated from the ones driving. The place has become a town center square with the possibilities that a square this size gives. The will of improving the town structure has become stronger in the local's and municipality's minds. People stay longer in the settlement, it boosts the attraction of the town and local businesses benefit from visitors influx. At the beginning, people were concerned about the loss of parking space. If some people did not notice anything, others accepted the change and think that it is easier to walk there.

TOKENISM

DESCRIPTION OF THE SPACE

The remoteness of Djúpivogur is based on several factors. The population density is low, the transportation links are not good enough, the job opportunities & METHODS USED are very few and there are the minimum of Djúpivogur is the geographical the East-fjords. If the settlement is composed of several public spaces, their quality is not good enough. In addition, there is no central place in Djúpivogur.

WHAT MAKES THE SPECIFICITY OF THE PROJECT

The project was initiated by the municipality of Djúpivogur in order to have better urban planning in

town. They commissioned TGJ Design Studio to manage the project. However, locals also contributed to decision making.

ROLE OF THE LOCAL COMMUNITY

daily-life-support The public space was created by facilities to live there. However, the arranging small wooden blocks most relevant remote characteristic in a row along the "Bakki" street to separate the lot and the street. allocation, due to its location on Now, the two areas are separated with big flower pots. In the defined public space, there are some movable benches with tables. The local community participated in the where people can meet and gather consultation process for the making of the town center's detailed landuse plan, including Kallabaki. The participation of the population was made possible through public town meetings and workshops. This project aso benefited from the public authorities listening carefully to the people's ideas.



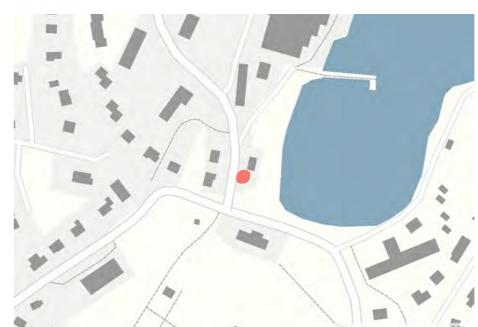




Kallabakki before the char ©Páll Jakob Líndal



Kallabakki full of people ©Páll Jakob Líndal





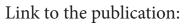
Djúpivogur, Municipality of Múlaþing, Iceland

more about this project



201 202





http://www1.uirs.si/en-us/book/id/119



